



Transnational Ecological Networks in Central Europe

Analysing and assessing landscapes without borders

ECONNECT International Workshop 4 November 2009, Bernin/France








Overview

- 1 History of the project
- 2 Project facts
- 3 Activities and outputs
- 4 Project regions
- 5 Current actions
- 6 TransECONNeCt











1 History of the project

Origin of the project idea based on a couple of former INTERREG projects:

→ Development of harmonised geoinformation systems in cross-border National Park regions

(INTERREG IIC NPIS 2000-2001, INTERREG IIIA GeNeSiS)

→ Building a transnational network of spatial information systems for a better management of cross-border national park regions

(INTERREG IIIB SISTEMaPARC 2004-2006)









- Forerunner projects as starting points for the idea of investigating transnational ecological networks
- Questions which led to the development of TransEcoNet:
 How strong are Central European protected areas connected among each other? Where do exist the main gaps?
 - How did natural landscapes develop in the past centuries?
 - What common natural and cultural heritage do cross-border protected regions link with their surrounding non-protected areas?
 - How can transnational ecological networks be extended and developed in a sustainable way?









2 Project facts

Priority 3	Using our environment responsibly
Area of intervention	Developing a high quality environment by managing and protecting natural resources and heritage
Budget	2.905.788 € (January 2009 – April 2012)
Project partners	16 partners from AT, CZ, DE, HU, PL, SI 22 associated institutions
Target groups	Public authorities, PA administrations, NGOs, researchers and scientists, general public









General objectives of the project:

- to achieve a sustainable development of landscapes
- to develop strategies how to manage transnational ecological networks in Central European border regions
- to raise public awareness for natural and cultural heritage of transboundary landscapes
- to contribute to a better connectivity of European ecosystems like the Alps, the Green Belt and the Carpathians







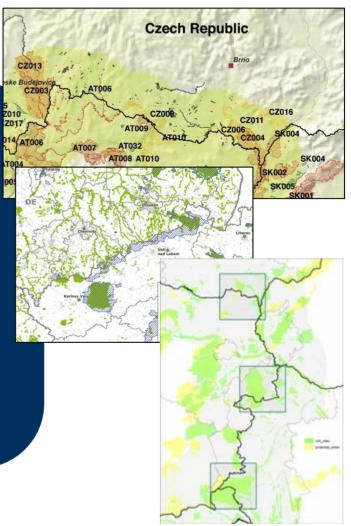


3 Activities and outputs

Inventory of transnational ecological networks (WP3)

- Gap and connectivitiy analysis
- Spatial structure analysis
- Investigation of existing ecological network cooperations and initiatives

<u>Outputs:</u> Recommendations for a sustainable management of ecological networks











History of ecological networks (WP4)

- Assessment of landscape change: land use and vegetation
- Comparative analysis of historical maps
- Evaluation of non-cartographic documents (e.g. photos, postcards, artworks, legends and myths)

<u>Outputs:</u> Spatial database with information of historical landscape development; recommendations for future land use within ecological networks









Ecosystem services and biodiversity (WP5)

- Investigation of landscape fragmentation and of spatial dispersion of species
- Case studies for a sustainable management of ecosystem services

Outputs: Strategies for the development of transnational ecological networks and for a sustainable management of ecosystem services















Awareness for natural and cultural heritage (WP6)

- Communication of ecological networks as biodiversity "lifelines"
- Strengthening peoples identification with their natural and cultural environment
- Visualisation of landscape change in maps, photos, documentary films etc.

<u>Outputs:</u> International exhibitions and presentations, regional workshops and seminars, excursions, case studies



10





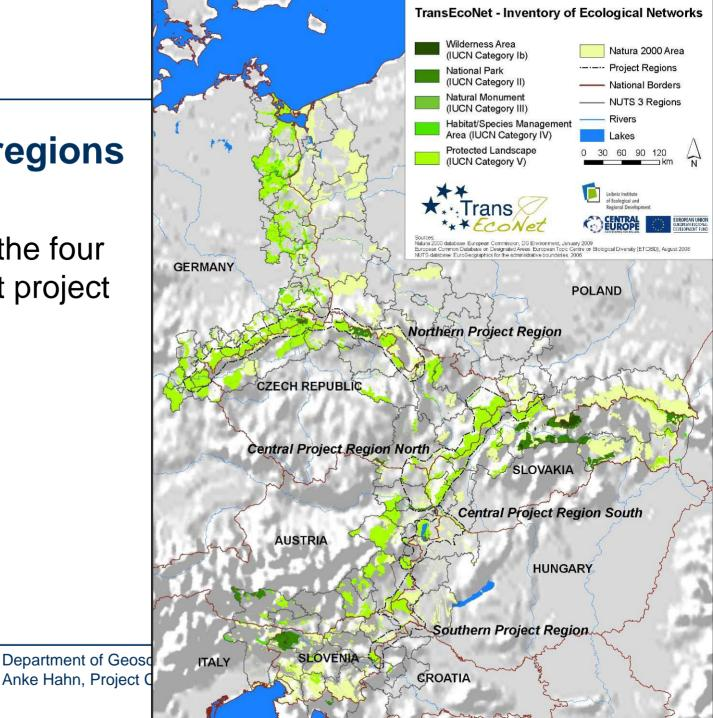


4 Project regions

Overview of the four TransEcoNet project regions

> **TECHNISCHE** UNIVERSITÄT

DRESDEN



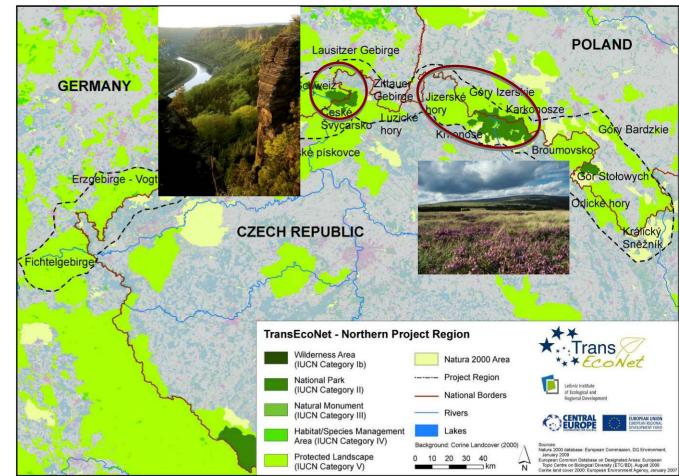




Northern Project Region

Transboundary focal areas:

- Elbe Sandstone Mountains (CZ/DE)
- Giant and Jizera Mountains (CZ/PL)





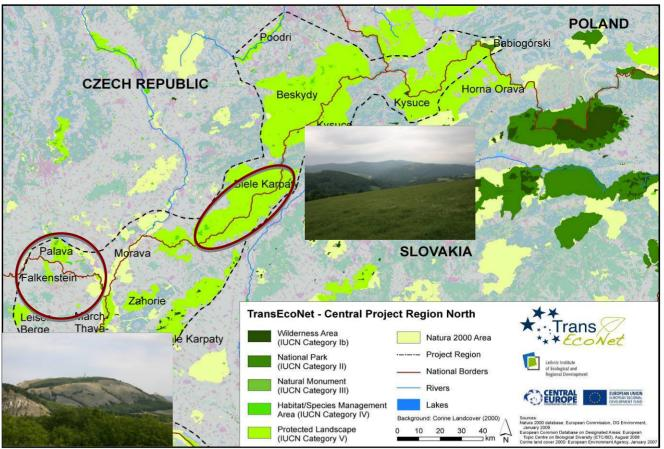




Central Project Region North

Transboundary focal areas:

- Lower Dyje River/Northeast ern Weinviertel (CZ/AT)
- White Carpathians (CZ/SK)





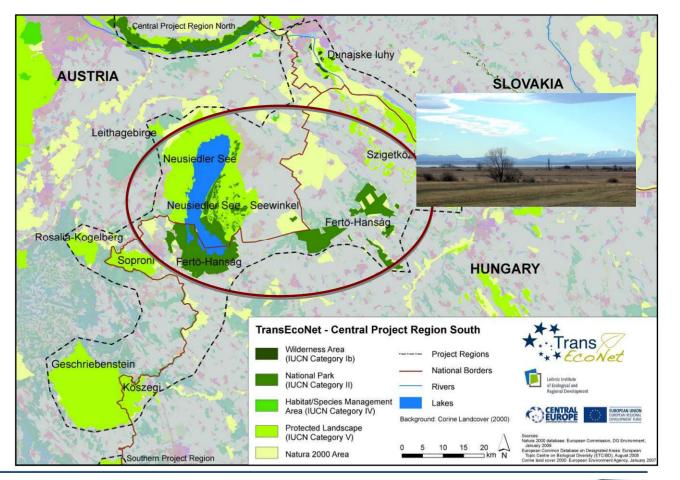




Central Project Region South

Transboundary focal area:

 Northern Burgenland/ Fertö-Hanság area (AT/HU)





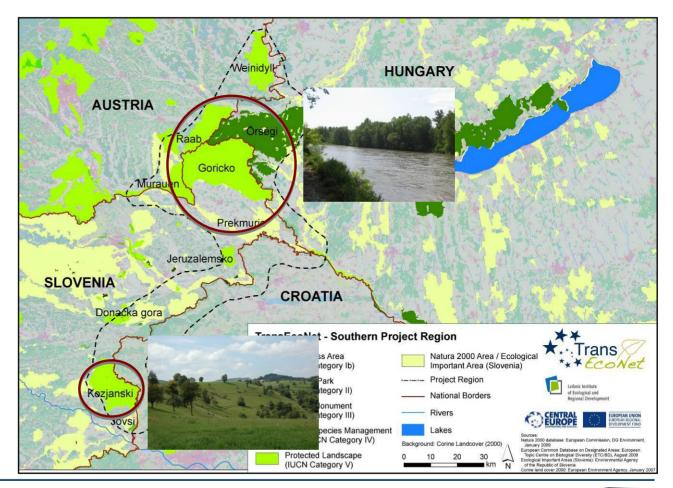




Southern Project Region

Transboundary focal area(s):

- Southern Burgenland/ Örsegi NP area/Pomurje (AT/HU/SI)
- Kozjanski Park (SI)









5 Current actions

WP3: Inventory of ecological networks

- Compilation of geographical maps on ecological networks in Central Europe on the Geoportal
- Spatial analyses of their transboundary connectivity
- Detection of distribution ranges of animal and plant species
- Mapping of potential ecological networks for wetland, woodland and mountainous habitats
- Investigation of existing initiatives on transnational ecological networks









WP4: History of ecological networks

- Collection of historical maps and non-cartographic documents on natural and cultural heritage of the focal areas
- Assessment of land use and vegetation cover change
- Development of a spatial data model and structure for comparative historical map analysis
- Manual of tools for transnational matching of historical maps









WP5: Ecosystem services and biodiversity

 Elaboration of basic concept for assessing landscape functionality and for evaluating ecosystem services at local and regional levels

WP6: Awareness for natural and cultural heritage

 Production of documentary films showing the landscape change and interviews with contemporary witnesses in selected focal areas









6 TransECONNeCt

- Transnational exchange of strategies, methods and tools
- Collaboration for raising political awareness of the importance of transnational ecological networks for nature protection in Europe
- Enhancement of the trans-European ecological network
- Support research activities on ecological networks → detection of common approaches, interests and ideas









Thank you! Merci! Danke! Grazie! Hvala!

anke.hahn@tu-dresden.de www.transeconet.eu

